
STATEMENT OF INFORMATION

3 TUSSOCK WAY, NORTH WONTHAGGI, VIC 3995

PREPARED BY PBE REAL ESTATE WONTHAGGI








STATEMENT OF INFORMATION

Section 47AF of the Estate Agents Act 1980



3 TUSSOCK WAY, NORTH WONTHAGGI, 🕮 - 🕒 -







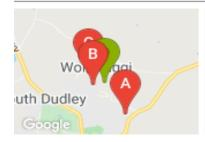
Indicative Selling Price

For the meaning of this price see consumer.vic.au/underquoting

Price Range:

\$310,000 to \$310,000

MEDIAN SALE PRICE



NORTH WONTHAGGI, VIC, 3995

Suburb Median Sale Price (Other)

\$1,100,000

01 July 2020 to 30 June 2021

Provided by: **pricefinder**

COMPARABLE PROPERTIES

These are the three properties sold within five kilometres of the property for sale in the last 18 months that the estate agent or agent's representative considers to be most comparable to the property for sale.



12 OBRIEN CCT, NORTH WONTHAGGI, VIC







Sale Price

\$297,500

Sale Date: 19/05/2021

Distance from Property: 1km





12 RIB CRT, NORTH WONTHAGGI, VIC 3995







Sale Price

\$280,000

Sale Date: 15/06/2021

Distance from Property: 325m





20 FAULT CRES, NORTH WONTHAGGI, VIC







Sale Price

\$312,000

Sale Date: 26/07/2021

Distance from Property: 496m



Statement of Information

Single residential property located outside the Melbourne metropolitan area

Sections 47AF of the Estate Agents Act 1980

Instructions: The instructions in this box do not form part of this Statement of Information and are not required to be included in the completed Statement of Information for the property being offered for sale.

The Director of Consumer Affairs Victoria has approved this form of the Statement of Information for section 47AF of the *Estate Agents Act 1980*.

The estate agent or agent's representative engaged to sell the property is required to prepare this Statement of Information. It must be used when a single residential property located outside the Melbourne metropolitan area is being offered for sale. The Determination setting out the local government areas that comprise the Melbourne metropolitan area is published on the Consumer Affairs Victoria website at consumer.vic.gov.au/underquoting. The indicative selling price in this Statement of Information may be expressed as a single price, or as a price range with the difference between the upper and lower amounts not more than 10% of the lower amount.

This Statement of Information must be provided to a prospective buyer within two business days of a request and displayed at any open for inspection for the property for sale.

It is recommended that the address of the property being offered for sale be checked at services.land.vic.gov.au/landchannel/content/addressSearch before being entered in this Statement of Information.

Property offered for sale

Address Including suburb and postcode

3 TUSSOCK WAY, NORTH WONTHAGGI, VIC 3995

Indicative selling price

For the meaning of this price see consumer.vic.gov.au/underguoting

Price Range: \$310,000 to \$310,000

Median sale price

Median price	\$1,100,000	Property type	Other	Suburb	NORTH WONTHAGGI
Period	01 July 2020 to 30 June 2021		Source	pricefinder	

Comparable property sales

These are the three properties sold within five kilometres of the property for sale in the last 18 months that the estate agent or agent's representative considers to be most comparable to the property for sale.

Address of comparable property	Price	Date of sale
12 OBRIEN CCT, NORTH WONTHAGGI, VIC 3995	\$297,500	19/05/2021
12 RIB CRT, NORTH WONTHAGGI, VIC 3995	\$280,000	15/06/2021
20 FAULT CRES, NORTH WONTHAGGI, VIC 3995	\$312,000	26/07/2021

This Statement of Information was prepared on:

23/09/2021

