

STATEMENT OF INFORMATION

130 MOOLA STREET, BALLARAT NORTH, VIC 3350 PREPARED BY SHANE BRENNAN, RED CIRCLE REAL ESTATE BALLARAT



STATEMENT OF INFORMATION

Section 47AF of the Estate Agents Act 1980



130 MOOLA STREET, BALLARAT NORTH, 🕮 3 🕒 1 😓 2

Indicative Selling Price

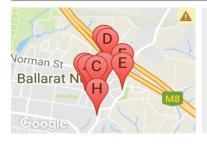
For the meaning of this price see consumer.vic.au/underquoting

Price Range:

330,000 to 350,000

Provided by: Shane Brennan, Red Circle Real Estate Ballarat

MEDIAN SALE PRICE



BALLARAT NORTH, VIC, 3350

Suburb Median Sale Price (House)

\$326,000

01 July 2016 to 30 June 2017

Provided by: **pricefinder**

COMPARABLE PROPERTIES

These are the three properties sold within five kilometres of the property for sale in the last 18 months that the estate agent or agent's representative considers to be most comparable to the property for sale.



16 ROBERT DR, BALLARAT NORTH, VIC 3350 📇 3 🗁 1 🚓 2

Sale Price \$300,000 Sale Date: 10/01/2017

Distance from Property: 209m



204 SIMPSON ST, BALLARAT NORTH, VIC 3350 📇 3 🛛 🕀 1 🖓 2

Sale Price \$373,000 Sale Date: 17/11/2016

Distance from Property: 255m







4 ROBERT DR, BALLARAT NORTH, VIC 3350

Sale Price \$380,000 Sale Date: 14/11/2016

Distance from Property: 116m

This report has been compiled on 15/08/2017 by Red Circle Real Estate Ballarat. Property Data Solutions Pty Ltd 2017 - www.pricefinder.com.au

© The State of Victoria. The State of Victoria owns the copyright in the Property Sales Data and reproduction of the data in any way without the consent of the State of Victoria will constitute a breach of the Copyright Act 1968 (Cth). The State of Victoria does not warrant the accuracy or completeness of the information contained in this report and any person using or relying upon such information does so on the basis that the State of Victoria accepts no responsibility or liability whatsoever for any errors, faults, defects or omissions in the information supplied.



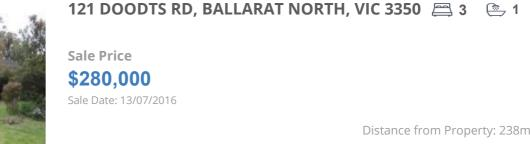


13 LOREN CL, BALLARAT NORTH, VIC 3350 🛛 📇 3 🕒 1 🚓 4

Sale Price \$339,111 Sale Date: 04/08/2016

Distance from Property: 340m



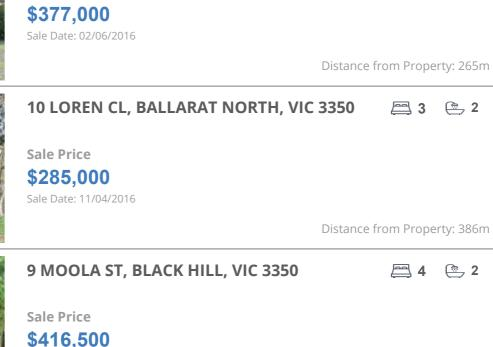


Sale Price

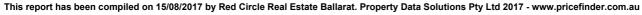
Distance from Property: 238m







Distance from Property: 388m



Sale Date: 09/12/2016

© The State of Victoria. The State of Victoria owns the copyright in the Property Sales Data and reproduction of the data in any way without the consent of the State of Victoria will constitute a breach of the Copyright Act 1968 (Cth). The State of Victoria does not warrant the accuracy or completeness of the information contained in this report and any person using or relying upon such information does so on the basis that the State of Victoria accepts no responsibility or liability whatsoever for any errors, faults, defects or omissions in the information supplied.





1 TEAL AVE, BALLARAT NORTH, VIC 3350

D

2

🚓 1

2

ھ (ھ

Statement of Information Single residential property located outside the Melbourne metropolitan area

Sections 47AF of the Estate Agents Act 1980

Property offered for sale

Address Including suburb and postcode

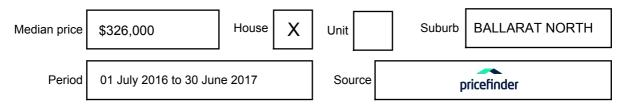
Indicative selling price

For the meaning of this price see consumer.vic.gov.au/underquoting

Price Range:

330,000 to 350,000

Median sale price



Comparable property sales

These are the three properties sold within five kilometres of the property for sale in the last 18 months that the estate agent or agent's representative considers to be most comparable to the property for sale.

Address of comparable property	Price	Date of sale
16 ROBERT DR, BALLARAT NORTH, VIC 3350	\$300,000	10/01/2017
204 SIMPSON ST, BALLARAT NORTH, VIC 3350	\$373,000	17/11/2016
4 ROBERT DR, BALLARAT NORTH, VIC 3350	\$380,000	14/11/2016
13 LOREN CL, BALLARAT NORTH, VIC 3350	\$339,111	04/08/2016



121 DOODTS RD, BALLARAT NORTH, VIC 3350	\$280,000	13/07/2016
1 TEAL AVE, BALLARAT NORTH, VIC 3350	\$377,000	02/06/2016
10 LOREN CL, BALLARAT NORTH, VIC 3350	\$285,000	11/04/2016
9 MOOLA ST, BLACK HILL, VIC 3350	\$416,500	09/12/2016

